## Intelligent transportation systems VANET Simulations

Miklós Máté

2017 November 14

## VANET

- Vehicular Ad-hoc NETwork
- We want to examine wireless communication among vehicles in road traffic
- This may include motorcycles, bicycles, pedestrians, trains, buses etc.
- RSU: Road-Side Unit (coordinator?)
- The main difference compared to MANET is the movement model
  - Movement is a challenge: find new paths fast and often
  - Sensors: random walk, Brownian motion
  - Cars move much faster than typical sensors (if they move at all)
  - Their movement pattern is more restricted: they follow the road network (except tank)

## **VANET** Simulations

• What is a simulation?



## VANET Simulations

• What is a simulation?



http://soccer.nbcsports.com/2017/05/28/
epic-fake-injury-mars-hungarian-league-title-match/

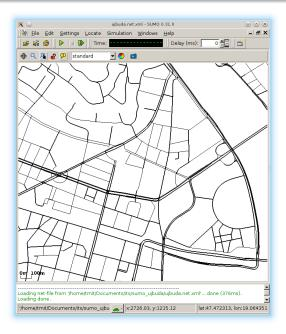
- What is a simulation?
  - Create a model of the object
  - Numerical computations on the abstract model
- Why?
  - Experiments are expensive
  - Experiments may be infeasible

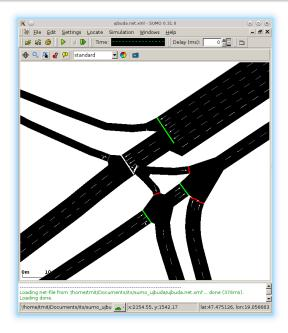
- Goals:
  - Road planning
  - City planning
  - Tuning traffic light programs
  - Examine inter-vehicle communication

- Granularity
  - Microscopic: vehicles are modeled individually with their paths, acceleration etc.
  - Macroscopic: a flow model for vehicle densities (testing the capacity of the road network)
  - Mesoscopic: somewhere in between, e.g. modeling groups of vehicles
- Output: data dump (positions, accelerations, damage), statistics, visualization
- Examples: MATSim, SUMO, PTV VisSim

## SUMO

- Simulation of Urban MObility
- Developed by DLR: Forschungszentrum der Bundesrepublik Deutschland für Luft- und Raumfahrt (Aerospace Research Center of Germany)
- Institute of Transportation Systems (Institut f
  ür Verkehrsystemtechnik), Berlin
- Open Source GPLv3 (Eclipse Public Licence v2)
- Supported platforms: Windows, Linux, (macOS)
- Current version: 0.31.0 (last year: 0.27.1)
- Microscopic simulation
- It has a GUI, also command line for batch mode
- http://sumo.dlr.de/
- http://sumo.dlr.de/wiki/Main\_Page





- Multi-lane roads, a lane is a directed edge
- Programmable traffic lights
- Public transport and pedestrians
- Sublane model: multiple 2-wheeled vehicles going parallel
- Detects collisions (by default things don't collide)
- Not just cities, one can simulate forklifts in a warehouse

• TraCI: Traffic Control Interface

- Programming interface to the simulator
- SUMO listens on a TCP port, an external program can connect and control the simulation
- There is a precisely specified network protocol (not XML)
- Library for C++, Java, Python
- Step simulation
- Query properties and states: parts of the road network, vehicles, traffic lights, GUI
- Intervene: add/remove/change vehicles/roads, control traffic lights, control what the GUI shows

• Creating road network for the simulation

- NETCONVERT: import network from a variety of formats
  - SUMO native descriptions: .nod.xml, .edg.xml, .con.xml, .typ.xml, .tll.xml  $\rightarrow$  .net.xml
  - Map data
  - File formats of other simulators (pl. Vissim, MATSim)
- NETGENERATE: generate abstract shapes (grid, spider, random)
- POLYCONVERT: imports geometric shapes from the map that are not part of the road network (e.g. outlines of buildings)

• Generating vehicle movements

- Theory: observe real traffic, import the data
- Trip: start and end points; Route: exact path including lanes
- MAROUTER: shortest path routing based on O/D matrix
- ACTIVITYGEN + DUAROUTER: generate population density, generate trips, generate routes
- JTRROUTER: given trip list, random walk with given turn probabilities in intersections
- DFROUTER: routes based on vehicle density measurements
- randomTrips.py: random trips, optionally calling DUAROUTER

#### • NETEDIT: graphical network editor

- public since 0.25
- Not integrated into the main GUI
- MESO: mesoscopic simulation
  - Public since 0.26
  - Uses a queueing model instead of moving the vehicles
  - They promise it to be 100x faster than the default simulator
  - Needs the same input and generates the same output

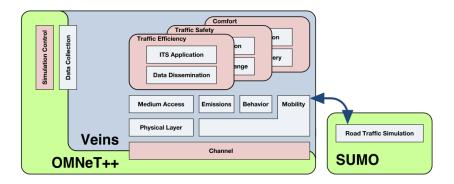
- Community-created map
- NOT copied from other maps, but their own cartographic measurements (GPS), the maps of cartographic companies are copyrighted!
- Worldwide community, mapping events
- Landmarks are not just the paying ones (like in Google Maps) but everything the community deemed interesting
- The database is freely downloadable and usable with attribution
- The local community creates it for itself, so the place marks are only available in the local language
- http://www.openstreetmap.org
- https://blog.openstreetmap.org/2012/01/17/ google-ip-vandalizing-openstreetmap/

# Demo!

- Vehicles in Network Simulation
- Simulate wireless communication among vehicles
- SUMO and OMNeT++ integrated with the TraCl interface
- Wide interational development team
- Current version is 4.6
- http://veins.car2x.org/

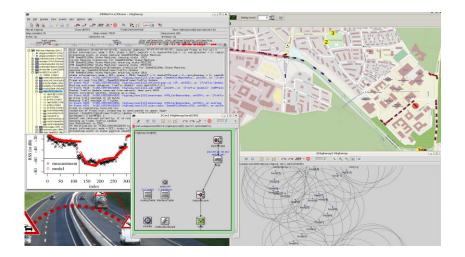
## Veins: OMNeT++

- Generic framework for event-based simulations
- Open source, freely available for academic use, OMNEST for commercial use
- Supported platforms: Windows, Linux, macOS
- Started as a Hungarian project (Varga András, BME-HIT)
- Current version: 5.2
- The simulator itself and the simple models are C++
- NED (NEtwork Description) language for constructing combined models and networks
- Theoretically not only computer network simulators are possible
- Components: Module, Gate, Channel, Message, Packet, Network
- Eclipse-based integrated development environment
- Simulations can be controlled and inspected with GUI
- IDE has data collection, processing, visualizing capabilities
- https://omnetpp.org/



### Veins

- This is a model library in OMNeT++
- First SUMO has to start with the desired map+routes in TraCl mode, then the Veins model can connect to it
- The simulation is controlled via the OMNeT++ interface, and the vehicles can be observed in the SUMO GUI
- It uses its own models for the network equipments instead of e.g. INET or MIXIM
- Focuses on IEEE 802.11p és IEEE 1609.4 DSRC/WAVE systems
- It's OMNet++ so it's easily expandable



## PTV Vissim

- This is the market-leading traffic simulator
- Planung Transport Verkehr AG (Karlsruhe), "Verkehr In Städten - SIMulationsmodell"
- Costs a lot of money, only supports Windows
- Based on the marketing it knows everything imaginable, but I couldn't try it out
- http://vision-traffic.ptvgroup.com/en-uk/products/ ptv-vissim/
- Two demonstration videos
  - https://www.youtube.com/watch?v=OtYby7QnyAE
  - https://www.youtube.com/watch?v=Ju9BbC2914I